



REGIONAL SPECIALISED METEOROLOGICAL CENTRE-TROPICALCYCLONES, NEWDELHI TROPICAL WEATHER OUTLOOK

DEMS-RSMC SPECIAL TROPICAL CYCLONES NEW DELHI DATED 20.03.2022

SPECIAL TROPICAL WEATHER OUTLOOK FOR NORTH INDIAN OCEAN (THE BAY OF BENGAL AND ARABIAN SEA) VALID FOR NEXT 120 HOURS ISSUED AT 0600 UTC OF 20.03.2022 BASED ON 0300 UTC OF 20.03.2022.

SUB: DEPRESSION OVER SOUTHEAST BAY OF BENGAL AND ADJOINING SOUTH ANDAMAN SEA

THE DEPRESSION OVER SOUTHEAST BAY OF BENGAL AND ADJOINING SOUTH ANDAMAN SEA, MOVED NEARLY NORTHWARDS AT A SPEED OF 12KMPH AND LAY CENTERED AT 0300 UTC OF TODAY, THE 20TH MARCH, OVER THE SAME REGION, NEAR LATITUDE 10.1°N AND LONGITUDE 92.6°E, ABOUT 110 KM NORTH-NORTHWEST OF CAR NICOBAR (43367)(NICOBAR ISLANDS), 170 KM SOUTH OF PORT BLAIR (43333) (ANDAMAN ISLANDS) AND 840 KM SOUTH-SOUTHWEST OF YANGON(48097) (MYANMAR). IT IS LIKELY TO MOVE NEARLY NORTHWARDS ALONG & OFF ANDAMAN & NICOBAR ISLANDS, INTENSIFY INTO A DEEP DEPRESSION BY 0000UTC OF 21ST AND INTO A CYCLONIC STORM BY 1200 UTC OF 21ST MARCH.

Forecast track and intensity are given in the following table:

Date/Time(UTC)	POSITION (LAT. ⁰N/ LONG. ⁰E)	MAXIMUM SUSTAINED SURFACE WIND SPEED (KMPH)	CATEGORY OF CYCLONIC DISTURBANCE
20.03.22/0300	10.1/92.6	40-50 GUSTING TO 60	DEPRESSION
20.03.22/1200	11.1/93.1	45-55 GUSTING TO 65	DEPRESSION
21.03.22/0000	12.4/93.4	55-65 GUSTING TO 75	DEEP DEPRESSION
21.03.22/1200	13.8/93.5	65-75 GUSTING TO 85	CYCLONIC STORM
22.03.22/0000	15.4/93.6	60-70 GUSTING TO 80	CYCLONIC STORM
22.03.22/1200	17.0/93.8	55-65 GUSTING TO 75	DEEP DEPRESSION

SATELLITE SHOWS INTENSITY OF THE SYSTEM IS CHARACTERISED AS T 1.0. ASSOCIATED BROKEN LOW AND MEDIUM CLOUDS WITH EMBEDDED INTENSE TO VERY INTENSE CONVECTION LAY OVER SOUTHEAST BAY OF BENGAL AND ADJOINING SOUTH ANDAMAN SEA BETWEEN LATITUDE 6.0N & 13.0N AND LONGITUDE 90.0E & 97.0E. MINIMUM CTT MINUS 93 DEG C (.) VERY INTENSE CONVECTION LIES IN SOUTHEAST SECTOR OF THE SYSTEM CENTER (.).

THE ESTIMATED MAXIMUM SUSTAINED WIND SPEED IS 25 KNOTS GUSTING TO 35 KNOTS. THE SEA CONDITION IS ROUGH TO VERY ROUGH OVER ANDAMAN SEA AND ADJOINING SOUTHEAST BAY OF BENGAL. THE ESTIMATED CENTRAL PRESSURE IS 1002 HPA.

PROBABILITY OF CYCLOGENESIS (FORMATION OF DEPRESSION):NIL: 0%, LOW: 1-33%, , MODERATE: 34-66% AND HIGH: 67-100% This is a guidance Bulletin for the WMO/ESCAP Panel Member countries,. Please visit respective National websites for Country specific Bulletins

REMARKS:

SEA SURFACE TEMPERATURE IS AROUND 29-30°C OVER ANDAMAN SEA, SOUTHEAST AND ADJOINING EASTCENTRAL BAY OF BENGAL (BOB). TROPICAL CYCLONE HEAT POTENTIAL IS AROUND 60-80 KJ/CM² OVER THE SAME REGION BECOMING LESS THAN 50 KJ/CM² OVER NORTH BOB. THE MADDEN JULIAN OSCILLATION (MJO) INDEX CURRENTLY LIES IN PHASE 3 WITH AMPLITUDE MORE THAN 1. IT WILL CONTINUE IN SAME PHASE FOR NEXT 2 DAYS AND MOVE TO PHASE 4 WITH AMPLITUDE REMAINING MORE THAN 1. THE PHASE AND AMPLITUDE OF MJO IS CONDUCIVE FOR ENHANCED CONVECTION AND HENCE CYCLOGENESIS OVER THE BOB DURING NEXT 2 DAYS. STRONG WESTERLIES, KELVIN WAVES AND EQUATORIAL ROSSBY WAVES ARE LIKELY TO PREVAIL OVER THE REGION DURING NEXT 3 DAYS WHICH WOULD FAVOUR INTENSIFICATION.

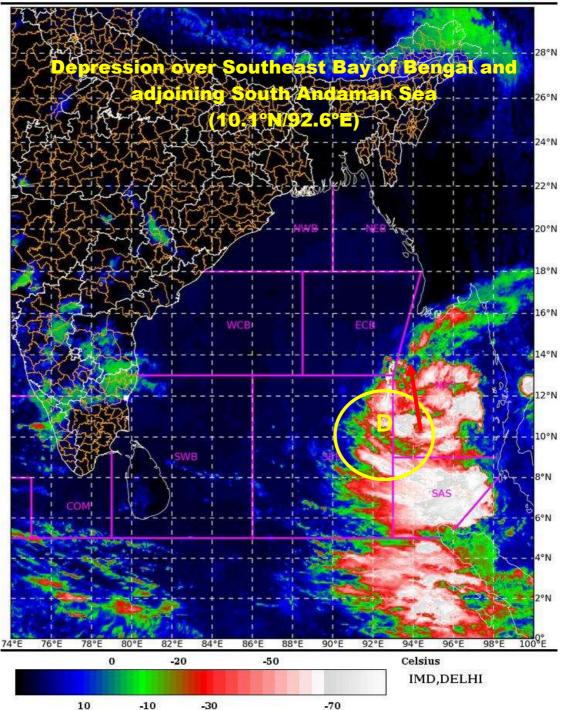
LOW LEVEL VORTICITY IS ABOUT 75 X10⁻⁶ S⁻¹ AROUND THE SYSTEM CENTRE WITH VERTICAL EXTENSION UPTO 500 HPA LEVEL. LOW LEVEL CONVERGENCE IS 20X10⁻⁵ S⁻¹ TO THE NORT OF SYSTEM CENTRE. UPPER LEVEL DIVERGENCE IS AROUND 20 X10⁻⁵ S⁻¹ AROUND THE SYSTEM CENTRE. VERTICAL WIND SHEAR IS MODERATE (15-20 KNOTS) AROUND THE SYSTEM CENTRE WITH DECREASING TREND (BECOMING 10-15 KNOTS) ALONG THE EXPECTED TRACK OF THE SYSTEM. CURRENT CONDITIONS INDICATE THAT THE SYSTEM IS LYING IN FAVOURABLE ENVIRONMENT.

NUMERICAL MODELS INCLUDING IMD GFS, ECMWF AND ECMWF ENSEMBLE, NCUM (REGIONAL), NCUM (GLOBAL) AND IMD MULTIMODEL ENSEMBLE (MME) ARE INDICATING SYSTEM TO BECOME A DEEP DEEPRESSION ON 21ST MARCH AND INTO A MARGINAL CYCLONIC STORM AROUND 22ND MARCH. HOWEVER, THERE IS VARIATION AMONG THESE MODELS W.R.T. PEAK INTENSITY WITH IMD GFS INDICATING HIGHER INTENSITY AND ECMWF & NCUM INDICATING INTENSIFICATION UPTO DEEP DEPRESSION STAGE ONLY. HOWEVER, MOST OF THE MODELS ARE UNANIMOUS REGARDING MOVEMENT OF SYSTEM TOWARDS MYANMAR AND ADJOINING SOUTHEAST BANGLADESH COASTS.

(RK JENAMANI) SCIENTIST-F RSMC NEW DELHI



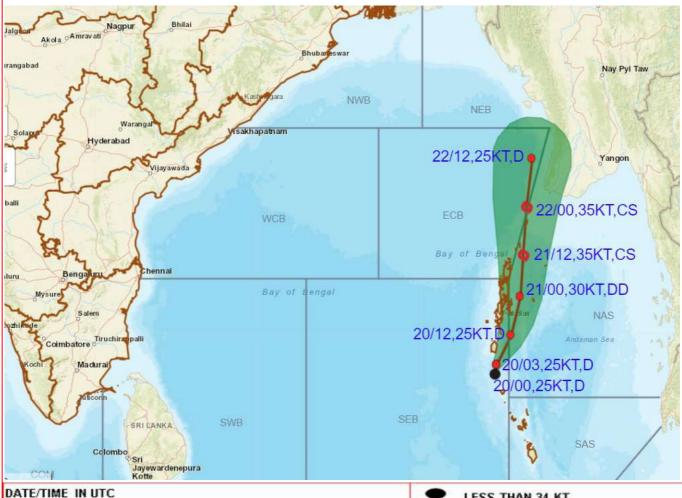




D: Depression



OBSERVED AND FORECAST TRACK ALONGWITH CONE OF UNCERTAINTY OF DEPRESSION OVER SOUTHEAST BAY OF BENGAL AND ADJOINING SOUTH ANDAMAN SEA ON 0300 UTC OF 20TH MARCH 2022



DATE/TIME IN UTC IST=UTC + 0530

L: LOW PRESSURE AREA

WML: WELL MARKED LOW PRESSURE AREA

D: DEPRESSION (17-27 KT)

DD: DEEP DEPRESSION (28-33 KT) CS: CYCLONIC STORM (34-47 KT)

SCS: SEVERE CYCLONIC STORM (48-63KT)

VSCS: VERY SEVERE CYCLONIC STORM (64-89 KT)

ESCS: EXTREMELY SEVERE CYCLONIC STORM (90-119 KT)

SuCS: SUPER CYCLONIC STORM (≥ 120 KT)

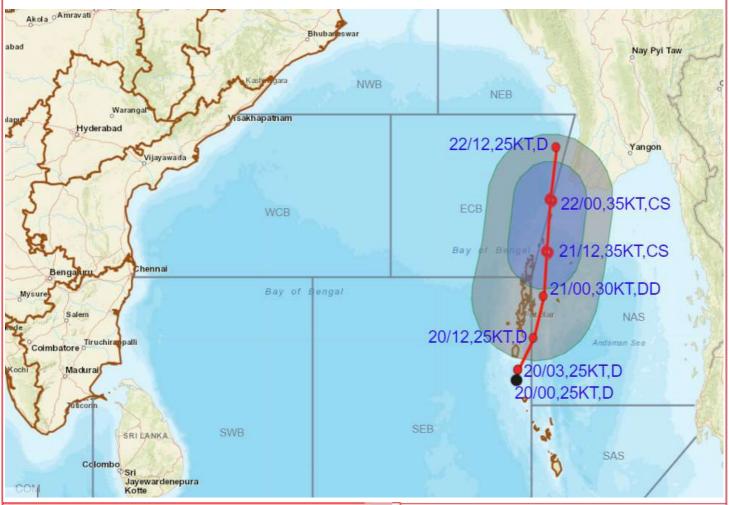
•	LESS THAN 34 KT
9	34-47 KT
9	≥ 48 KT
	OBSERVED TRACK
	FORECAST TRACK
	CONE OF UNCERTAINTY

STATIONS	DISTANCE(KM) AND DIRECTION FROM STATIONS			
SIATIONS	20.03.22/0300	21.03.22/0000	22.03.22/0000	
Yangon	840,SSW	570,SSW	310,WSW	
Carnicobar	110,NNW	370,N	700,N	
Hut bay	50,S	220,NNE	550,NNE	
Portblair	170,S	110,NE	430,NNE	
Maya bundar	320,5	80,SE	290,NNE	

N:NORTH, NNE:NORTH-NORTHEAST, NE:NORTHEAST, ENE:EAST-NORTHEAST, E:EAST, SE:SOUTHEAST, SSE:SOUTH-SOUTHEAST, S:SOUTH, SSW:SOUTH-SOUTHWEST, SW:SOUTHWEST, WSW:WEST-SOUTHWEST, W:WEST, WNW:WEST-NORTHWEST, NW:NORTHWEST, NNW:NORTH-NORTHWEST



OBSERVED AND FORECAST TRACK ALONGWITH QUADRANT WIND DISTRIBUTION OF DEPRESSION OVER SOUTHEAST BAY OF BENGAL AND ADJOINING SOUTH ANDAMAN SEA ON 0300 UTC OF **20TH MARCH 2022**



DATE/TIME IN UTC IST=UTC + 0530

L: LOW PRESSURE AREA

WML: WELL MARKED LOW PRESSURE AREA

D: DEPRESSION (17-27 KT)

DD: DEEP DEPRESSION (28-33 KT)

CS: CYCLONIC STORM (34-47 KT)

SCS: SEVERE CYCLONIC STORM (48-63KT) VSCS: VERY SEVERE CYCLONIC STORM (64-89 KT)

ESCS: EXTREMELY SEVERE CYCLONIC STORM (90-119 KT)

SuCS: SUPER CYCLONIC STORM (≥ 120 KT)

•	LESS THAN 34 KT
6	34-47 KT
6	≥ 48 KT
	OBSERVED TRACK
	FORECAST TRACK
	CONE OF UNCERTAINTY
AREA	OF MAXIMUM SUSTAINED WIND SPEED:
1	28-33 KT (52-61 KMPH)
	34-49 KT (62-91 KMPH)
	50-63 KT (92-117 KMPH)
	≥ 64 KT (≥118 KMPH)
	48

IMPACT OVER THE SEA				
MSW (knot/kmph)	Impact	Action		
28-33 (52-61)	Very rough seas	Total suspension of fishing operations		
34-49 (62-91)	High to very high seas	Total suspension of fishing operations		
50-63 (92-117)	Very high seas	Total suspension of fishing operations		
≥ 64 (≥118)	Phenomenal	Total suspension of fishing operations		

INDIA METEOROLOGICAL DEPARTMENT FISHERMAN WARNING FOR BAY OF BENGAL AND ARABIAN SEA

